ncbussafety.org

North Carolina Department of Public Instruction-Raleigh North Carolina

TIMS Case Studies

Developing Snow Routes In Avery County





Avery County is nestled in the mountains of western North Carolina along the Tennessee border.

Avery County experiences an average of 20 cancellations, 15 two-hour delays and a handful of early dismissals each school year due to inclement weather.









Occasionally, your local NCDOT will review the street network throughout the county and update the list of roads that will be State Maintained moving forward.

State Maintained roads will typically receive some Road Services (road salt, brine, snow plow, etc.) from NCDOT before, during and after inclement weather.

For counties like Avery, where snow regularly creates hazardous road conditions for Bus Travel, some LEAs have developed Limited Snow Routes in TIMS based on the list of State Maintained Roads provided by NCDOT.

Following a reduction to the number of State Maintained Roads in 2015, the Avery County Schools Transportation Department was asked by the School Superintendent to reevaluate their "Plan B" Snow Routes.

The evaluation and redesign of "Snow Plan B" was performed by staff in the Avery County Schools Transportation Department.

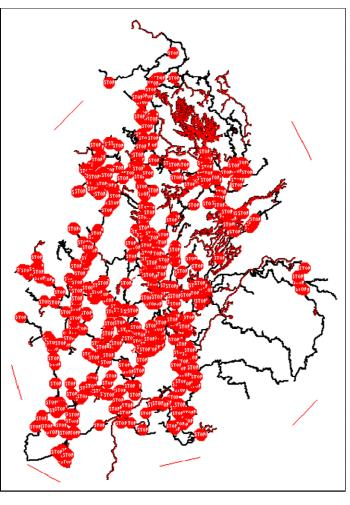
TIMS Operator: Linda King

Transportation Director: Brian King







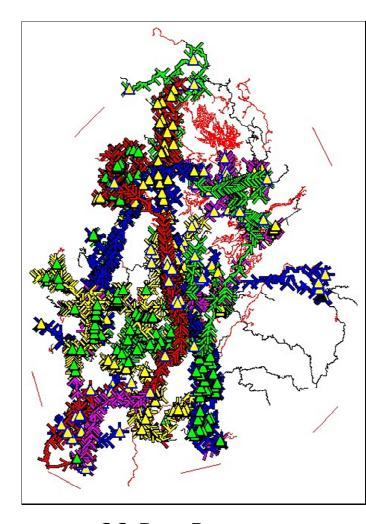


1,100 Student Stops on Routes

On a typical day in Avery County...

They Transport...

- Up to 1,400 Riders
- Getting On or Off at 1,100 Stop Locations
- Going To or From 9 Schools
- Riding 29 Buses
- Totaling 2,800 Miles per day



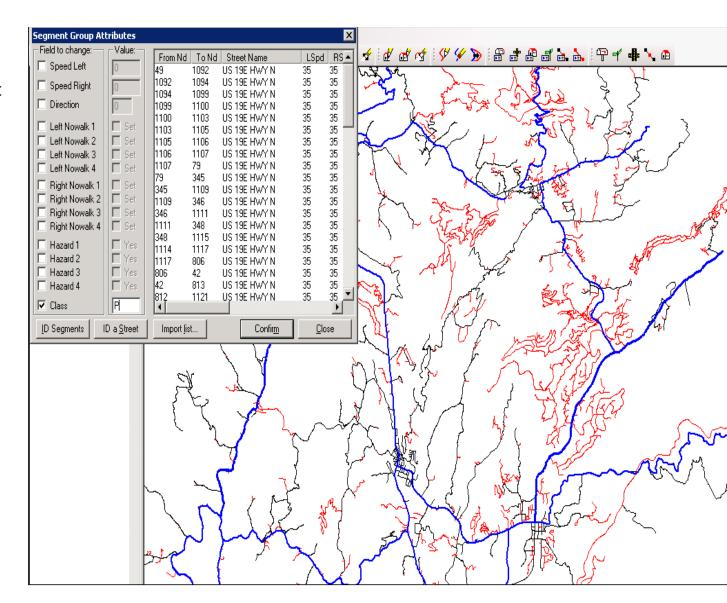
29 Bus Routes Servicing 9 Schools

After obtaining the updated list of State Maintained Roads from the Department of Transportation, TIMS Staff used the MARIS Street Attribute called Feature Class to code each of the State Maintained Roads they would be willing to travel during bad weather.

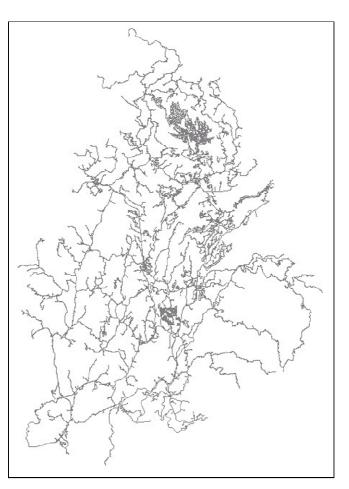
In this example, they used a Feature Class code of "P" to identify the main streets, roads and highways they would be travelling under this project.

MARIS Edits were made using Group Attributes so that a Feature Class of "P" could quickly be applied to all segments for a particular street.

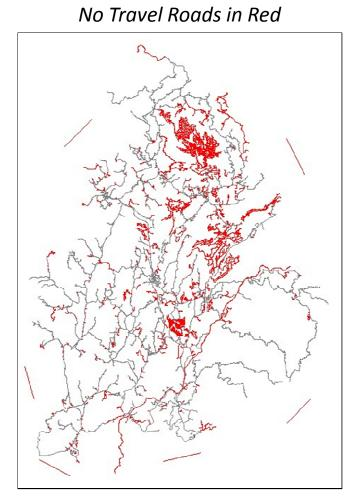
After coding each of the streets they would be traveling, a "Class P" Autostreet Layer was created to allow color coding of the main roads and highways.



Base TIMS Map for Avery County

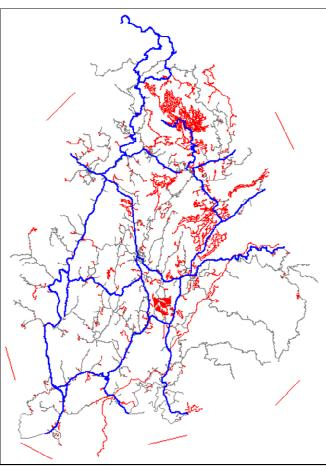


TIMS Map for Avery County



TIMS Map for Avery County

Plan B Snow Roads in Blue

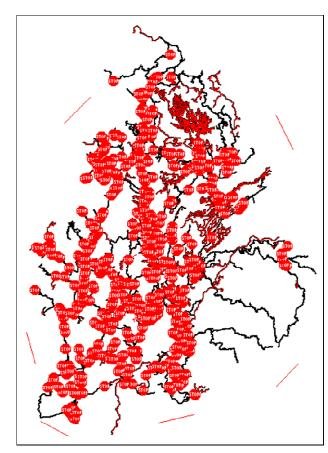


First, TIMS Staff reviewed the normal stops that were already located on the identified State Maintained Road as these stops could continue to be serviced during bad weather.

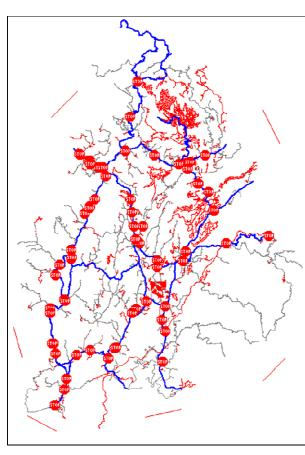
TIMS Staff then identified the normal stops on roads that will not be serviced during bad weather.

For stops in these areas, TIMS Staff created Community Stops at safe locations nearest the student. Many of these community stops are places of business, churches or other areas previously approved as a designated pick up or drop off point.

After this process, the estimated number of bus stops dropped from 1,100 during normal weather, to just 101 Stops under the current Snow Plan.



1,100 Stops on Daily Routes



101 Stops
On Snow Routes

Transportation Operation Differences

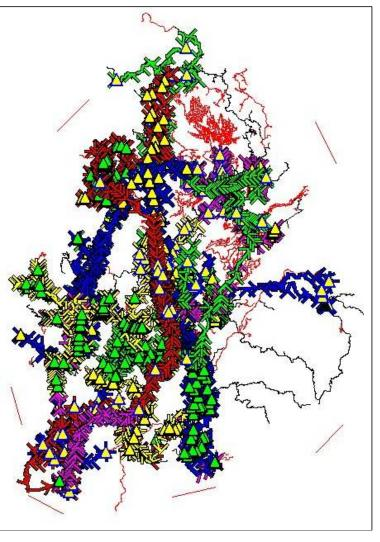
Regular Routes vs. Snow Routes

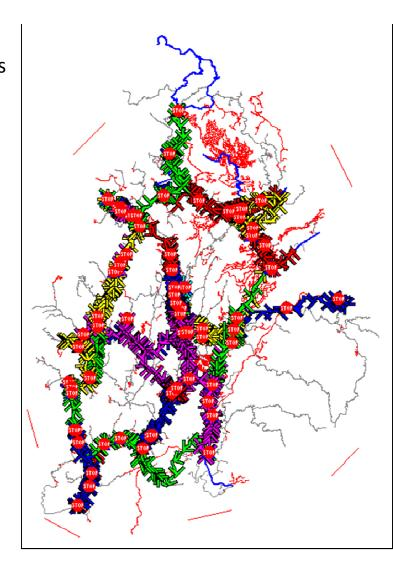
Regular Routes:

- 29 Buses
- 1,100 Stops
- 2,800 Miles
- 1,400 Riders

Snow Routes:

- 29 Buses
- 101 Stops
- 1,250 Miles
- 1,400 Riders





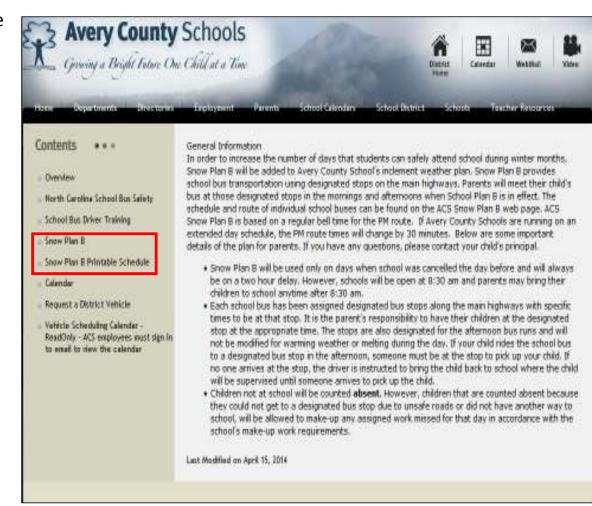
After completing the redesign, Avery County Schools posted a link on their website to notify parents about the implementation of Snow Plan B and when these routes would be used throughout the school year.

Snow Plan B is used when school was cancelled the day before and is on a Two-Hour delay for the current school day.

Afternoon stop locations are not modified for warming weather or melting during the day, so if Snow Plan B is utilized in the morning, the same Routes will be performed in the evening.

A parent or guardian must be present at the designated stop location, otherwise the driver is instructed to return the child to school, where they will be supervised until someone arrives to pick them up.

In addition to this information, the Designated Stops and Times for Snow Plan B are also posted on the website as a reference for parents.



Snow Plan 8 Add 20 minutes for extended days! Snow Plan B Bus Routes and Schedules

Avery High School/Avery Middle School/Newland Elem.

Bus	Location	AM arrival	AM departure	PM arrival	PM departure
128	Sam Brewer Rd	9:00	9:05	3:27	3:32
128	Newland Sq Presbyterian	9:20	9:25	3:17	3:22
Bus	Location	AM arrival	AM departure	PM arrival	PM departure
130	J's Market	8:59	9:04	4:07	4:12
130	Sunrise Market	9:05	9:10	3:57	4:02
130	Old Elk Park Supermkt	9:11	9:16	3:50	3:55
130	Jack Hicks Trucking	9:18	9:23	3:43	3:48
130	Banner Cabinet	9:31	9:36	3:25	3:30
130	Dr. Lindsey's Office	n/a	ti/a	2:45	2:50
Bus	Location	AM arrival	AM departure	PM arrival	PM departure
132	Elk Valley Church	8:50	8:55	4:07	4:12
132	Store at Heaton	9:00	9:05	3:57	4:02
132	Heaton Christian Church	9:09	9:14	3:50	3:55
132	Times Square Diner	9:28	9:33	3:29	3:34
132	Quik Jack's Elk Park Hwy	9:41	9:46	3:17	3:22
Bus	Location	AM arrival	AM departure	PM arrival	PM departure
120	Plumtree Post Office	8:50	8:55	4:07	4:12
120	Russell's Antiques	9:09	9:14	3:50	3:55
Bus	Location	AM arrival	AM departure	PM arrival	PM departure
105	Frank Presbyterian Ch.	8:29	8:34	4:35	4:40
105	Old Minneapolis School	8:49	8:54	4:22	4:27
105	Belview Church	8:59	9:04	4:04	4:09
105	CMS/FT Elem.	9:12	9:17	3:48	3:53
105	Quik Jacks Elk Park Hwy	9;25	9:30	3:36	3:41
105	Ingles	9:33	9:38	3:26	3:31
105	Scotchman	9:41	9:46	3:17	3:22

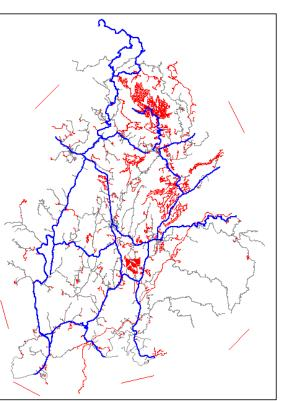
Snow Plan 8 Add 20 minutes for extended days! Snow Plan B Bus Routes and Schedules

Bus	Location	AM arrival	AM departure	PM arrival	PM departure
116	Linville VFD	9:25	9:30	3:34	3:39
116	Linville Mart	9:35	9:40	3:25	3:30
116	Montezuma Post Office	9:44	9:49	3:15	3:20
Bus	Location	AM arrival	AM departure	PM arrival	PM departure
1830	End of Edgemont Rd	8:55	9:05	3:55	4:00
1830	Turnaround on 221	9:10	9:15	4:10	4:15
1830	Sugar Mtn #2/Newland Hwy	9:45	9:50	3:20	3:25
Bus	Location	AM arrival	AM departure	PM arrival	PM departure
119	Chevron St-Jonas Ridge	9:21	9:26	3:43	3:48
119	Christe's Corner	9:32	9:37	3:30	3:35
119	Laurel Country Store	9:40	9:45	3:20	3:25
Bus	Location	AM arrival	AM departure	PM arrival	PM departure
112	Mt Calvary Church	8:55	9:00	4:08	4:13
112	Old Benner Elk School	9:12	9:17	3:55	4:00
112	Lowe's Hardware	9:20	9(25	3:42	3:47
112	Lawe's Foods	9:32	9:37	3:27	3:32
Bus	Location	AM arrival	AM departure	PM arrival	PM departure
108	Sunrise Shopping Ctr	8:52	8:57	4:04	4:09
108	Old Banner Elk School	9:07	9:12	3:55	4:00
100	Constitution (all labor	0.15	0.20	1.15	2.71

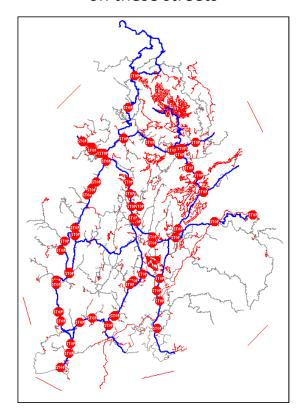
Summary of Steps:

Developing Snow Routes In Avery County

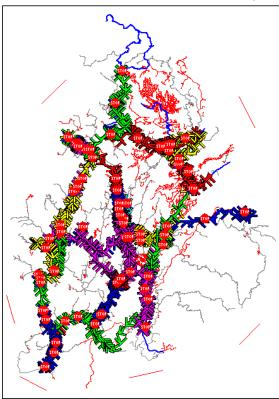
Step 1: Identify and Code streets in MARIS



Step 2: Create Safe Stops on these streets



Step 3: Create Bus Runs and Routes based on the Safe Stops





TRANSPORTATION INFORMATION MANAGEMENT SYSTEM

ncbussafety.org

North Carolina Department of Public Instruction-Raleigh North Carolina

TIMS Case Studies

Ouestions?

Developing Snow Routes
In
Avery County



